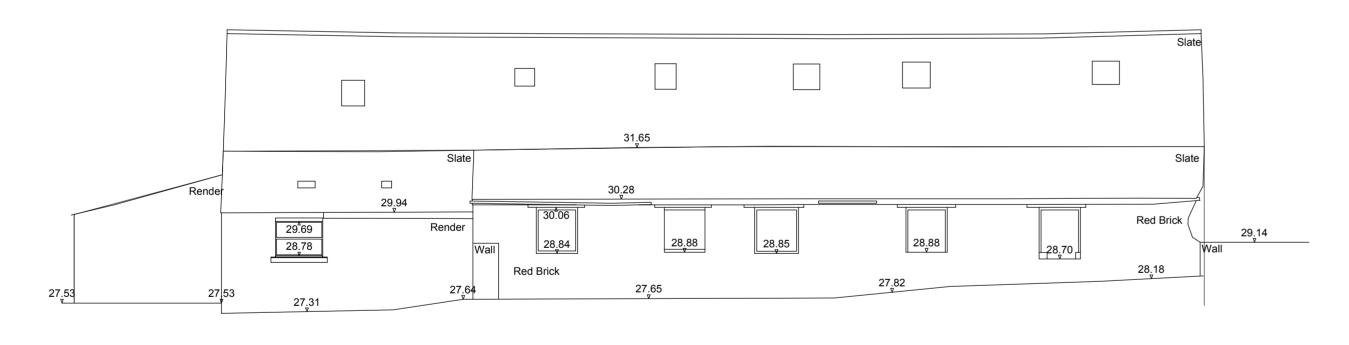


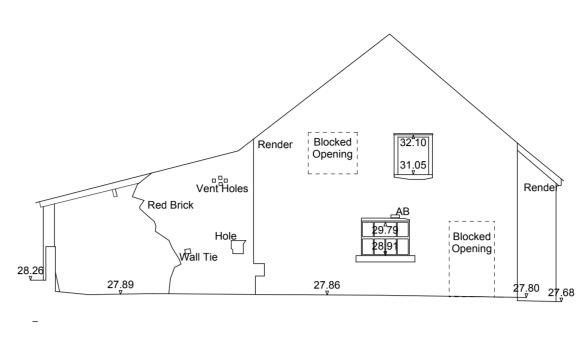
▼ 26.00m above OS Datum

North East Elevation



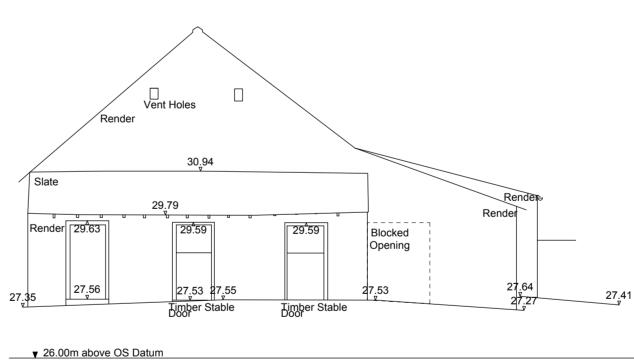
South West Elevation

▼ 26.00m above OS Datum



▼ 26.00m above OS Datum





North West Elevation

this drawing is to be read in conjunction with all relevant consultants and specialists drawings. the architect is to be notified of any discrepancies before proceeding. do not scale from this drawing. all dimensions are to be checked on site. this drawing is subject to copyright.

A Issued for Planning

August 2015

stanton andrews architects

44 york street clitheroe BB7 2DL

t 01200 444490

e mail@stantonandrews.co.uk w stantonandrews.co.uk

Mr + Mrs Gaffing New Hall Barn

Existing Elevations

drg.no.	1471 / E	X03 _{rev.}	Α
ae drawn.	aug.15 _{date.}	scale.	1:100 @ A1