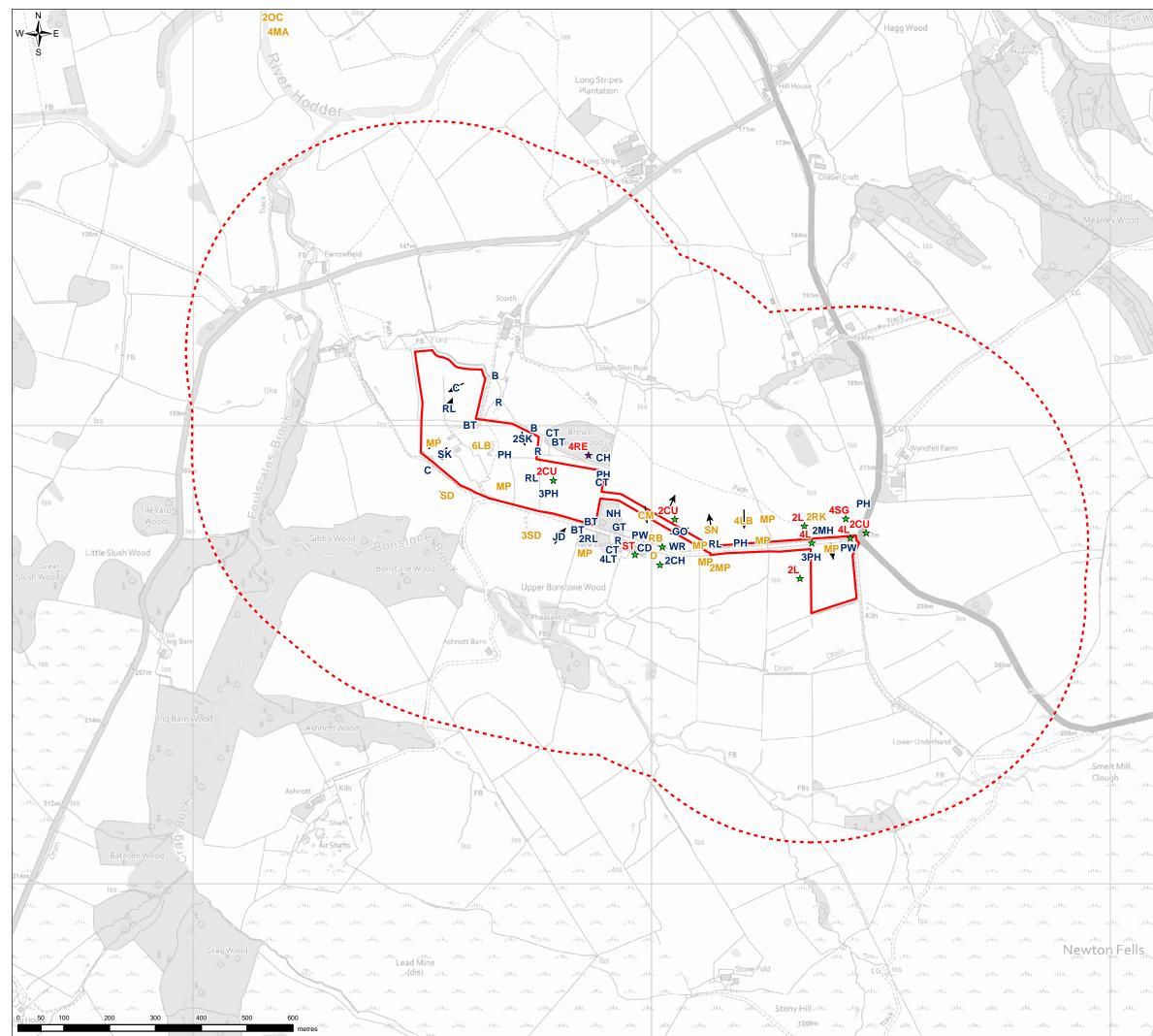
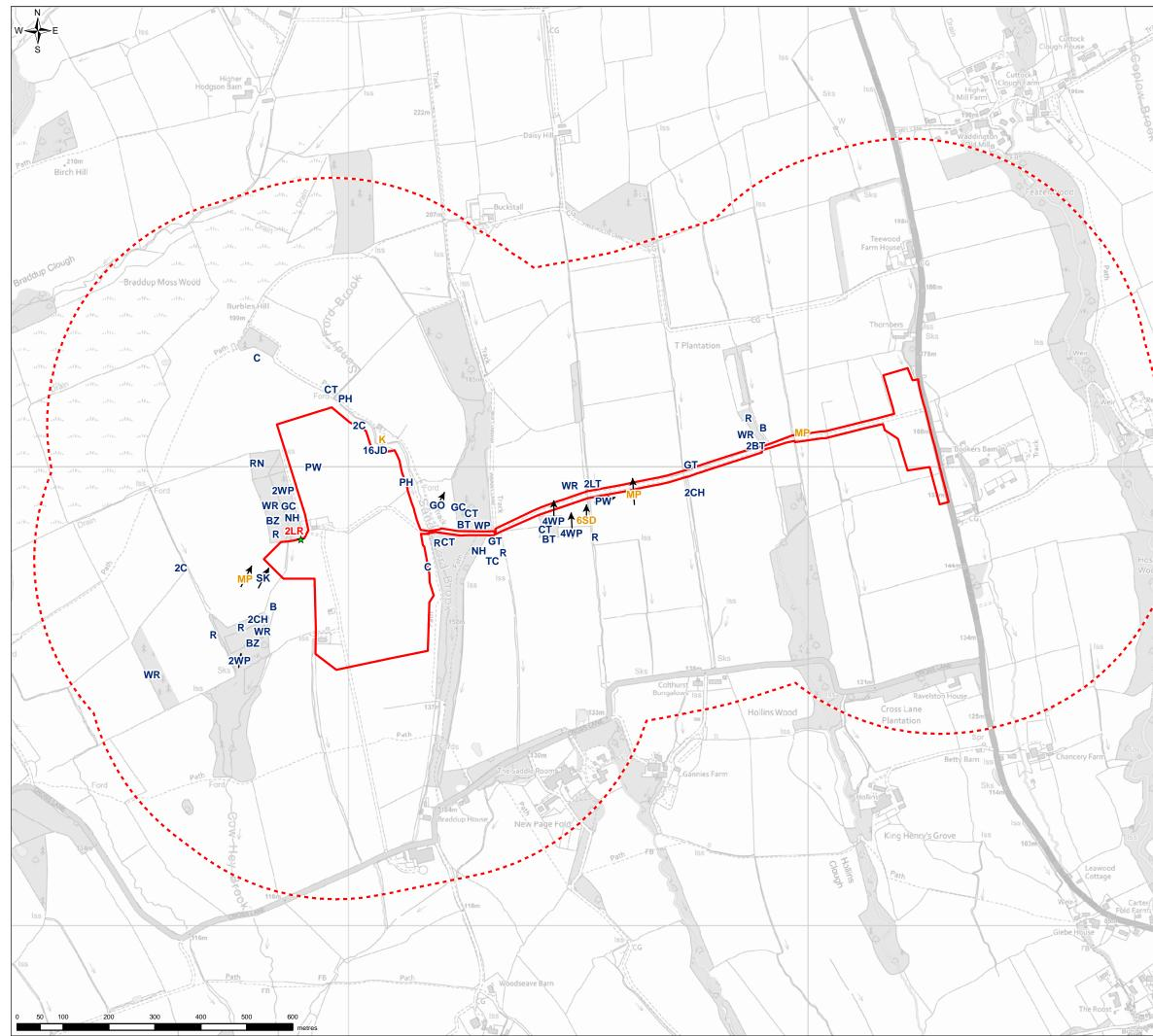


The copyright of this document, which contains information of a proprietary nature, is vested in United Utilities Water Limited. The content of this document may not be used for purposes other than that for which it has been supplied and may not be reproduced, either wholly or in part, in any way whatsoever. It may not be used by, or its contents divulged to any other person whatsoever without the prior written permission of United Utilities Water Limited. Copyright Acknowledgement: Use of Ordnance Survey map data sanctioned by the controller of H.M. Stationery Office. OS Licence Number 100019326 and 0100031673. Crown copyright reserved. Unauthorised production infringes copyright. Contains OS data © Crown copyright and database right 2021.

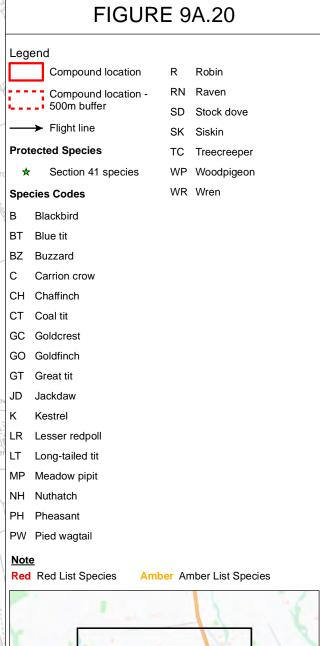


The copyright of this document, which contains information of a proprietary nature, is vested in United Utilities Water Limited. The content of this document may not be used for purposes other than that for which it has been supplied and may not be reproduced, either wholly or in part, in any way whatsoever. It may not be used by, or its contents divulged to any other person whatsoever without the prior written permission of United Utilities Water Limited. Copyright Acknowledgement: Use of Ordnance Survey map data sanctioned by the controller of H.M. Stationery Office. OS Licence Number 100019326 and 0100031673. Crown copyright reserved. Unauthorised production infringes copyright. Contains OS data © Crown copyright and database right 2021.

	FIGURE 9A.20									
	Legend									
		Compound lo	ocation	MH	Moorhen					
2		Compound lo	ocation -	MP	Meadow pipit					
		500m buffer		NH	Nuthatch					
2		→ Flight line		OC	Oystercatcher					
	Prot	ected Species		PH	Pheasant					
\smallsetminus	*				Pied wagtail					
15	*		pecies	R	Robin					
I	Spee	cies Codes		RB	5					
2	В	Blackbird		RE RK	5					
	ΒT	Blue tit		RL						
	C	Carrion crow		SD	00 1 0					
	CD	Collared dove		SG						
	CH	Chaffinch		SK	5					
-		Common gull Coal tit		SN						
dh	CU	Curlew		ST	·					
	D	Dunnock		WR	Wren					
rain/	GO	Goldfinch								
		Great tit								
attri,	JD	Jackdaw								
5	L	Lapwing								
	LB	Lesser black-ba	cked							
аh,		gull								
	LT MA	Long-tailed tit Mallard								
ли,	Note									
au,	Red Red List Species Amber Amber List Species									
	3	X	175	24	100					
лu,		F1		1	1-3 P					
al.	Hill	Law		X	(A. +					
		1.1-1								
лı,		11.1		3						
		1-13		(St					
-										
aller		~ //			5					
	rkett	Fell								
alter alter	rkett	Fell		Store	- +==					
	rkett	Fell	Crag	Hill Store	, Hall					
ster,	rkett	Fell	Grag		vshotme					
alte,	0 VERSION	MK AN LS	Due Initial Issue		2400					
utter utter	0	MK AN LS AUTH CHKD REVI	Due Initial Issue D REASON FOR ISSUE	skpit Brow	18/03/2021 DATE					
ster,	0	MK AN LS AUTH CHKD REVI	Due Initial Issue D REASON FOR ISSUE	skpit Brow	18/03/2021 DATE					
arter, arter,	0	MK AN LS AUTH CHKD REVI	Due Initial Issue D REASON FOR ISSUE	skpit Brow	18/03/2021 DATE					
atter atter atter	0	MK AN LS AUTH CHKD REV	Initial Issue Reason For Issue	ite	18/03/2021 DATE					
atter atter atter	0	MK AN LS AUTH CHKD REV	Due Initial Issue D REASON FOR ISSUE	ite	18/03/2021 DATE					
alls, alls, alls,	0	MK AN LS AUTH CHKD REV Wate	Initial Issue Reason For ISSUE	iteo liteo rth Wea	18/03/2021 DATE					
alb, alb, alb,	0	MK AN LS AUTH CHKD REVI	Initial Issue REASON FOR ISSUE	ATER LIN SILIENCE ISILIENCE	18/03/2021 DATE					
alter alter alter alter alter	0 VVERSION	MK AN LS AUTH CHKD REVI	Initial Issue REASON FOR ISSUE	The solution of the solution o	IB/03/2021 DATE DATE					
alter alter alter alter alter	0 VERSION SCALE 1:8,000	MK AN LS AUTH CHKD REVI Wate HAWESWATER BIN	Initial Issue REASON FOR ISSUE REASON FOR ISSUE DUIDE DUIDE FOR THE NO ED UTILITIES W AQUEDUCT RE RO SURVEY - V MARL HILL SI	The solution of the solution o	18/03/2021 DATE					



The copyright of this document, which contains information of a proprietary nature, is vested in United Utilities Water Limited. The content of this document may not be used for purposes other than that for which it has been supplied and may not be reproduced, either wholly or in part, in any way whatsoever. It may not be used by, or its contents divulged to any other person whatsoever without the prior written permission of United Utilities Water Limited. Copyright Acknowledgement: Use of Ordnance Survey map data sanctioned by the controller of H.M. Stationery Office. OS Licence Number 100019326 and 0100031673. Crown copyright reserved. Unauthorised produce infringes copyright. Contains OS data © Crown copyright and database right 2021.



Elm Oough	Eaves	00	ndu F	Burbles Hill Wadd og tr Pinder tri Date Hill	Cop
0	МК	AN	LS	Initial Issue	18/03/2021
VERSION	AUTH	CHKD	REVD	REASON FOR ISSUE	DATE
		v	Vater	For the North West	
				QUEDUCT RESILIENCE PROGRAM	
			r Bird	D SURVEY - VISIT 7 (MARCH 2020) MARL HILL SECTION PAGE 3 of 3	
SCALE 1:8,000	\		r Bird	D SURVEY - VISIT 7 (MARCH 2020) MARL HILL SECTION	IME SHEET SIZE A3

0

ed production

RVBC-MH-FIG-009-01-20