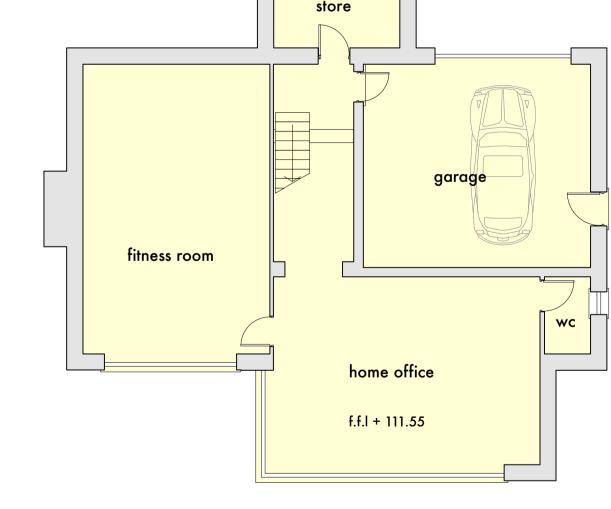
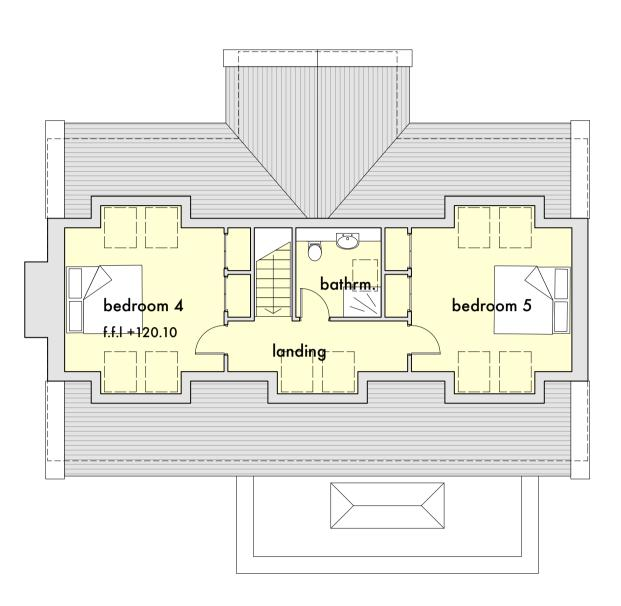


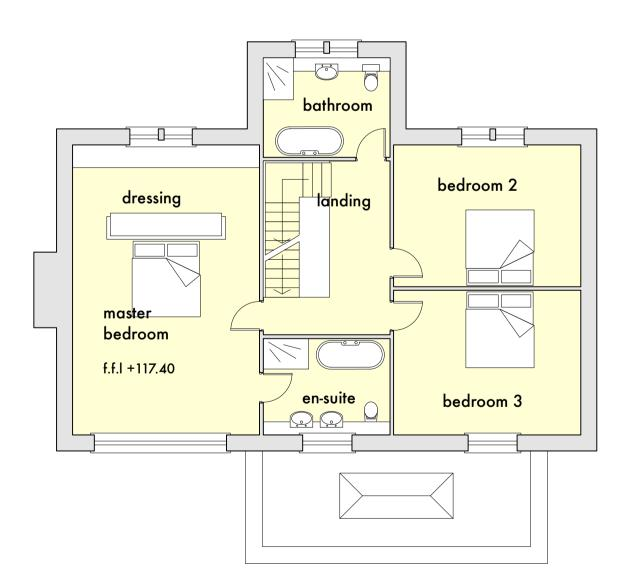


lower ground floor





second floor



first floor

Stanton Andrews do not accept liability for any loss or degradation of information held in the drawing resulting from the translation from the original file format to any other file format or from the recipients reading of it in any other programme or an earlier version of the programme. Stanton Andrews accepts no liability for use of this drawing by parties other than the party for whom it was prepared or for purposes other than those for which it was prepared.

DWG issues - when this drawing is issued in DWG format it is an uncontrolled version and is provided to enable the recipient to prepare its own documents/drawings for which it is solely responsible. It is based on background information current at the time of issue. Stanton Andrews accepts no liability for any alterations to, additions to or discrepancies arising out of changes to such background information which occur after it has been issued by Stanton Andrews.

ision	date	note	
	28.05.19	issued for planning	
	03.08.21	planning	
	09.11.21	planning application	



44 york street clitheroe BB7 2DL

t. 01200 444490	e. mail@stantonandrews.co.uk	w. stantonandrews.co.uk	
project		project number	drawing num
11 old road		1909	03
proposed p		00	
1 to 100 @ A1	october 21	planning	revis